

#### **United States Department of Agriculture** National Agricultural Statistics Service

# Wisconsin Ag News – Crop Progress & Condition



 $Upper\ Midwest\ Region\ -\ Wisconsin\ Field\ Office\ \cdot\ 2811\ Agriculture\ Drive\ \cdot\ Madison\ WI\ 53718-6777\ \cdot\ (608)\ 287-4775$  $fax~(855)~271\text{-}9802 \cdot www.nass.usda.gov/wi$  Cooperating with Wisconsin Department of Agriculture, Trade and Consumer Protection

November 21, 2022

Media Contact: Greg Bussler

Wisconsin had 3.5 days suitable for fieldwork for the week ending November 20, 2022, according to the USDA's National Agricultural Statistics Service. The state received its first widespread snowfall of the season limiting the amount of fall tillage and corn harvest that was able to be completed.

Topsoil moisture condition rated 2 percent very short, 16 percent short, 75 percent adequate and 7 percent surplus. Subsoil moisture condition rated 2 percent very short, 18 percent short, 75 percent adequate and 5 percent surplus.

Harvest of **corn** for grain was 77 percent complete, 12 days behind last year but even with the 5-year average. Moisture content of corn harvested for grain was 19 percent.

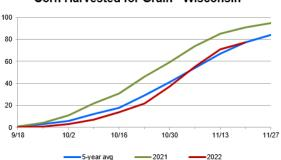
Winter wheat emerged was at 95 percent. Winter wheat condition was rated 83 percent good to excellent statewide, down 1 percentage point from last week.

**Fall tillage** was 77 percent complete, 3 days behind last year.

#### **Crop Condition as of November 20, 2022**

Item	Very Poor	Poor	Fair	Good	Excellent	
	(percent)	(percent)	(percent)	(percent)	(percent)	
Wheat, winter	0	1	16	66	17	

#### Corn Harvested for Grain - Wisconsin



## Crop Progress as of November 20, 2022

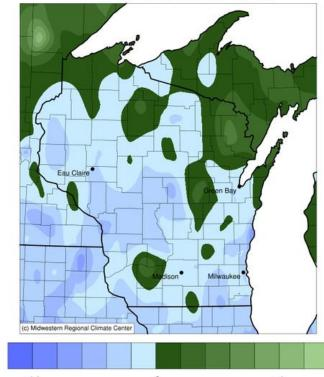
	Districts									State			
ltem	NW	NC	NE	WC	С	EC	sw	sc	SE	This week	Last week	Last year	5-year avg
	(percent)	(percent)	(percent)										
Corn harvested for grain	70	52	58	80	70	68	86	84	86	77	71	91	77
Fall tillage	78	68	70	71	85	83	83	71	79	77	71	82	63
Wheat, winter, emerged	98	90	93	99	94	96	97	94	97	95	94	99	89

## Days Suitable for Fieldwork and Soil Moisture Condition as of November 20, 2022

	Districts								State			
Item	NW	NC	NE	WC	С	EC	SW	SC	SE	This week	Last week	Last year
	(days)	(days)										
Days suitable	3.5	2.3	2.8	2.4	4.2	4.1	4.1	3.9	4.1	3.5	4.9	5.6
	(percent)	(percent)										
Topsoil moisture												
Very short	2	0	0	5	0	0	1	3	2	2	2	5
Short	23	3	2	32	0	3	17	27	22	16	16	19
Adequate	70	91	76	62	92	77	78	67	69	75	75	72
Surplus	5	6	22	1	8	20	4	3	7	7	7	4
Subsoil moisture												
Very short	4	0	0	5	0	0	2	4	3	2	2	9
Short	27	4	8	33	5	1	21	27	23	18	17	17
Adequate	64	93	77	62	88	88	72	68	70	75	77	71
Surplus	5	3	15	0	7	11	5	1	4	5	4	3

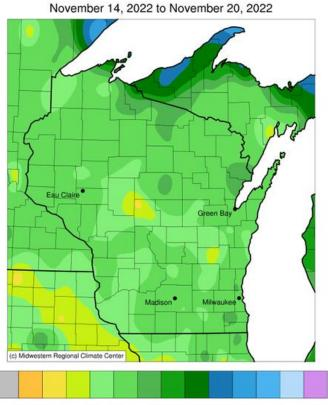
#### Average Temperature (°F): Departure from 1991-2020 Normals

November 14, 2022 to November 20, 2022



-14 -9 -4
Stations from the following networks used: WBAN, COOP, FAA, GHCN, ThreadEx, CoCoRaHS, WMO, ICAO, NWSLI,
Midwestern Regional Climate Center
cli-MATE: MRCC Application Tools Environment
Generated at: 11/21/2022 10:39:54 AM CST

# Accumulated Precipitation (in)



0.01 0.05 0.1 0.2 0.3 0.5 0.75 1 1.5 2 2.5 3 4
Stations from the following networks used: WBAN, COOP, FAA, GHCN, ThreadEx, CoCoRaHs, WMO, ICAO, NWSLI,
Midwestern Regional Climate Center cli-MATE: MRCC Application Tools Environment Generated at: 11/21/2022 10:38:13 AM CST

## Weather Information: Week Ending November 20, 2022

District and State	Tempe	rature	Precip	itation	Growing Degree Days 1			
	Average	Departure from Normal <sup>2</sup>	Total	Departure from Normal <sup>2</sup>	Since April 1	Departure from Normal <sup>2</sup>		
Northwest	21.5	-9.2	0.41	-0.15	2,144	134		
North Central	20.6	-9.6	0.44	-0.12	1,962	87		
Northeast	23.5	-8.4	0.44	-0.05	2,111	173		
West Central	23.6	-10.0	0.35	-0.19	2,593	92		
Central	24.6	-9.8	0.31	-0.18	2,489	94		
East Central	25.8	-9.8	0.31	-0.13	2,413	92		
Southwest	25.6	-9.9	0.29	-0.22	2,708	97		
South Central	26.1	-10.5	0.32	-0.13	2,709	82		
Southeast	26.6	-11.1	0.35	-0.07	2,695	72		
Wisconsin	23.5	-9.7	0.37	-0.14	2,351	106		

<sup>&</sup>lt;sup>1</sup> Base 50° F.

<sup>&</sup>lt;sup>2</sup> Normal based on 1991-2020 data.